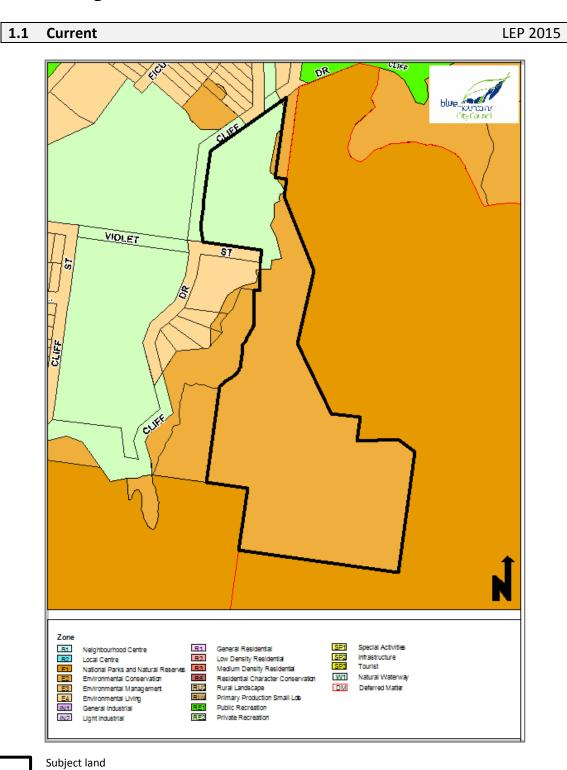
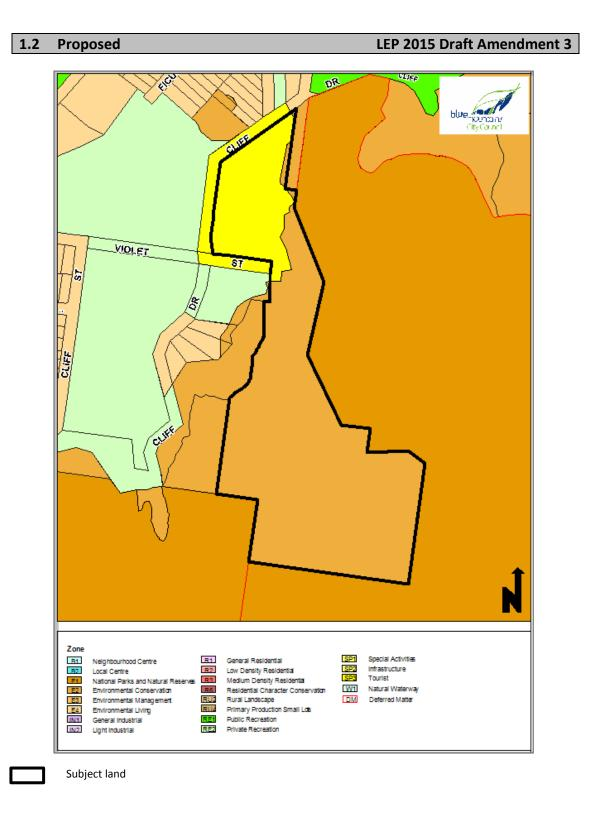
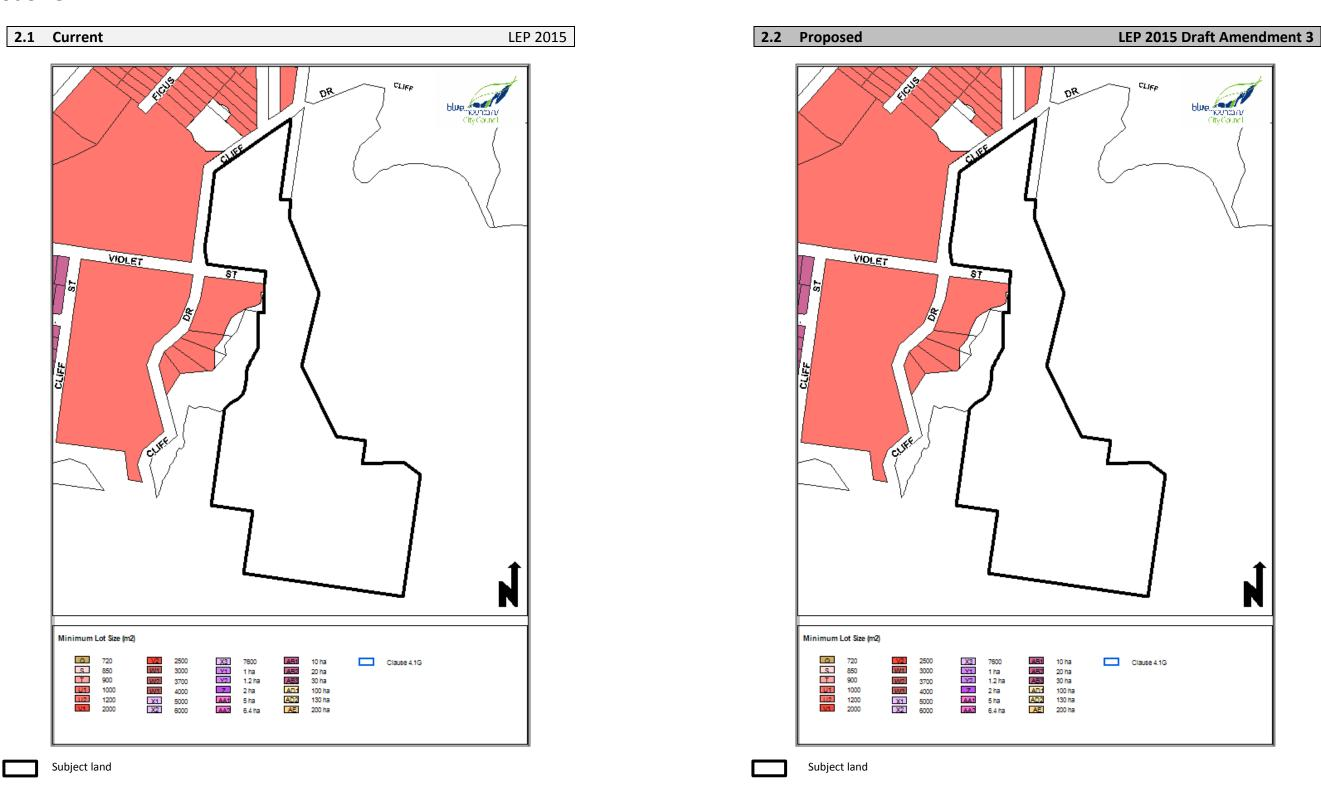
1 Land Zoning



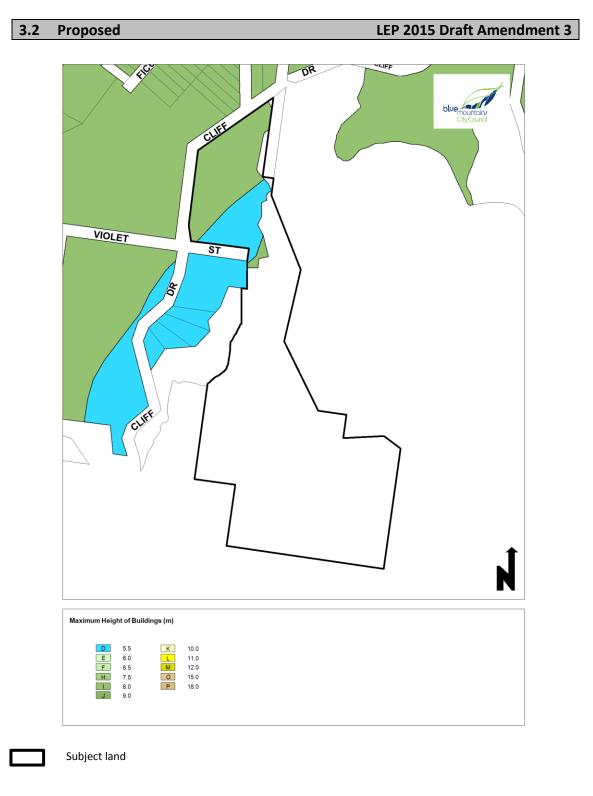


2 Lot Size

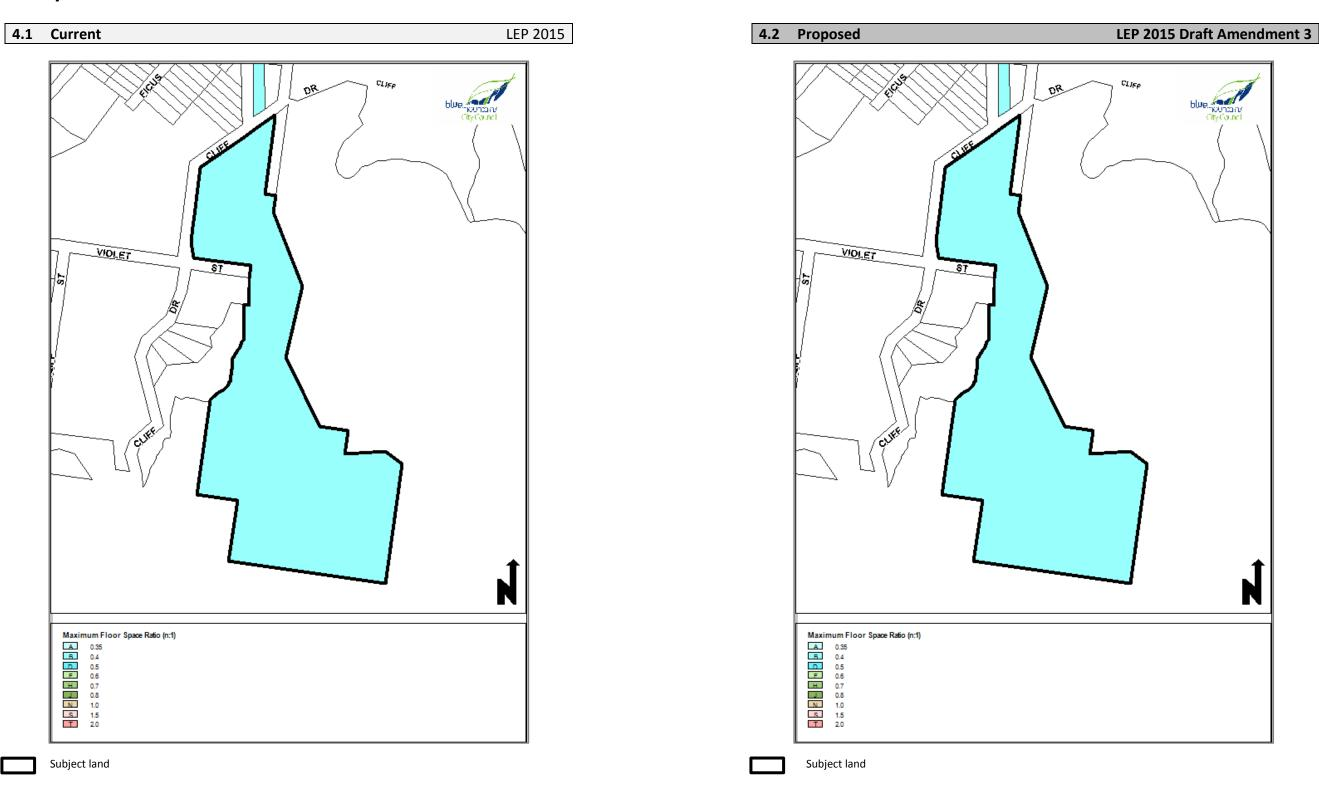


3 Height of Buildings

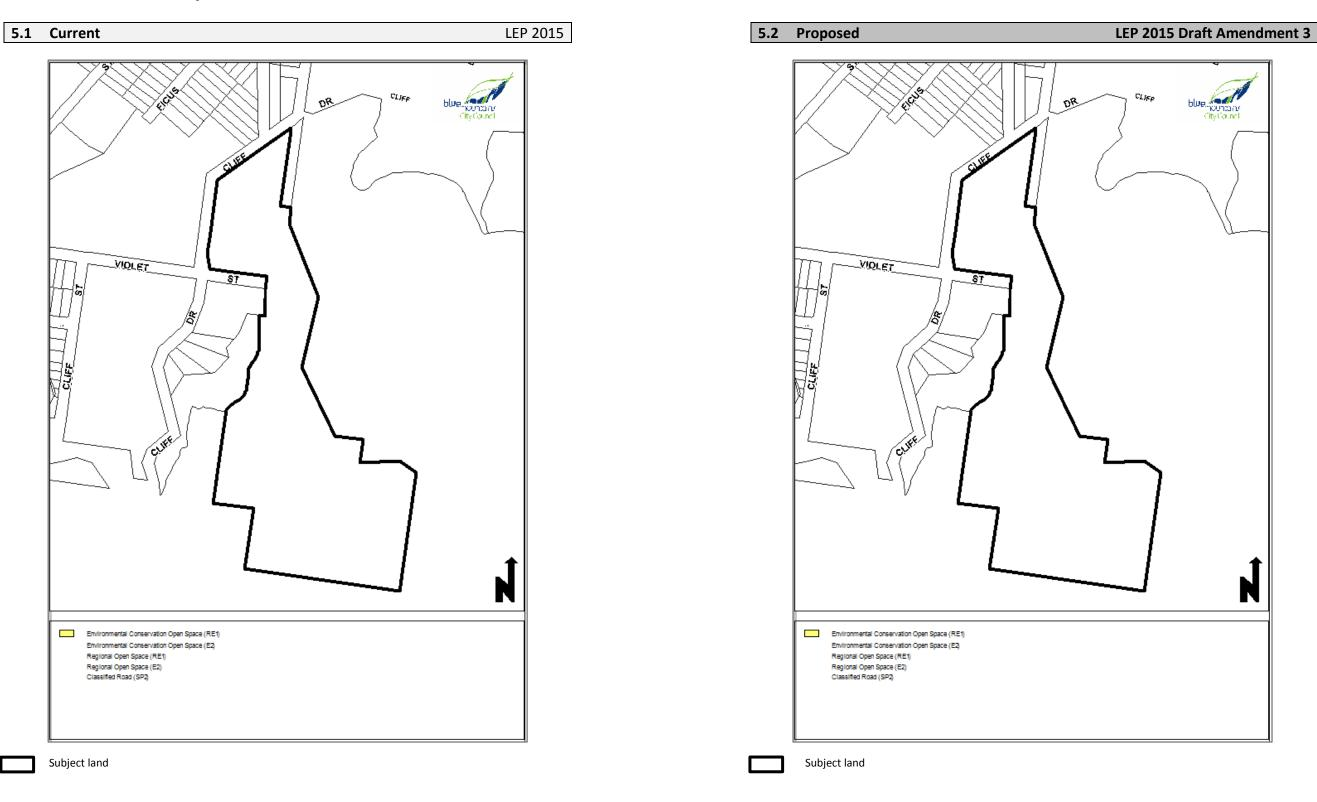
3.1 Current LEP 2015 VIOLET Maximum Height of Buildings (m) K 10.0 L 11.0 M 12.0 O 15.0 P 18.0 D 5.5 E 6.0 F 6.5 H 7.5 I 8.0 J 9.0



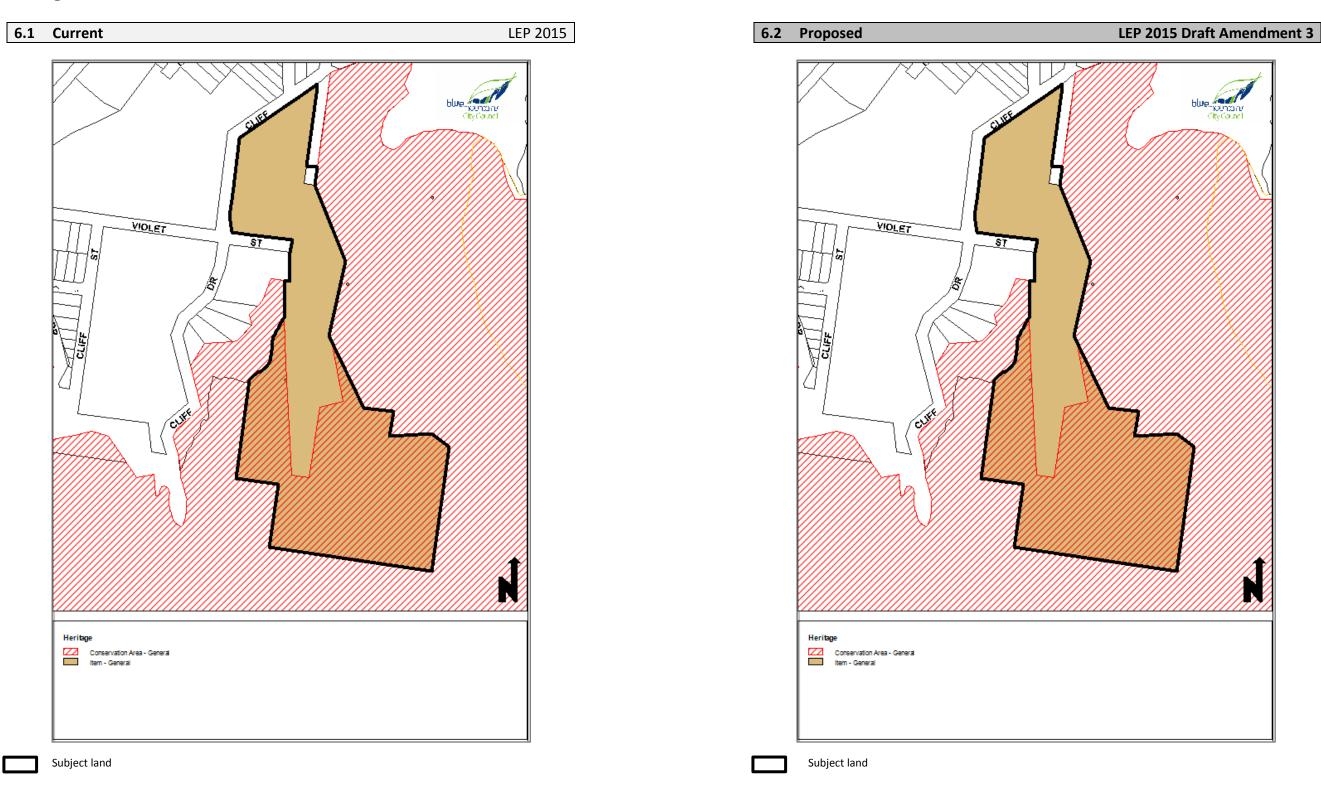
4 Floor Space Ratio



5 Land Reservation Acquisition



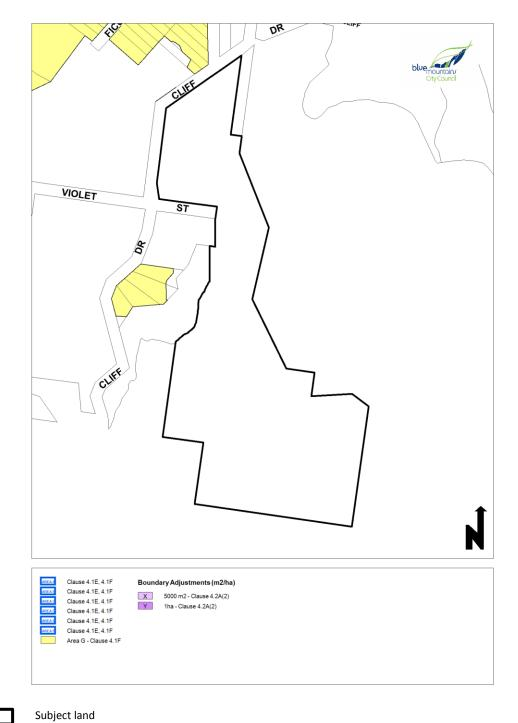
6 Heritage



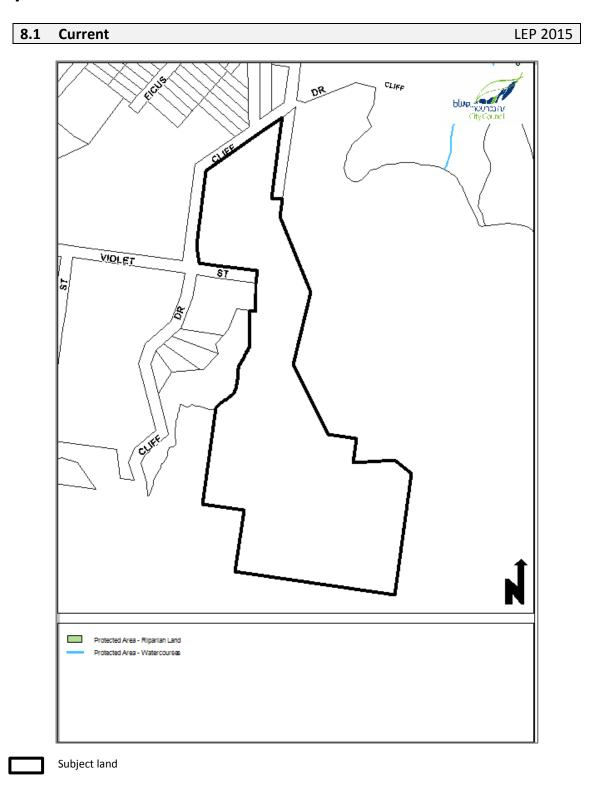
LEP 2015 Draft Amendment 3

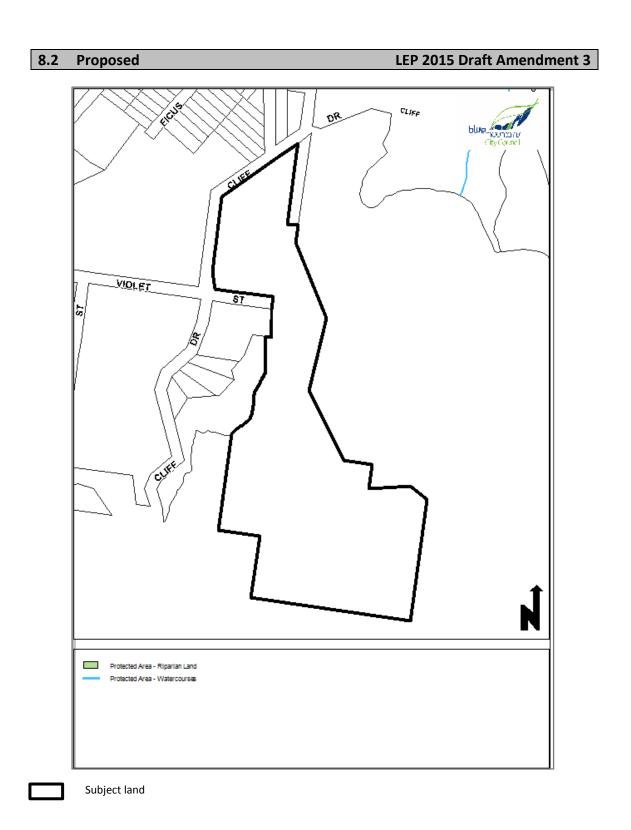
7 Lot Averaging

7.1 Current 7.2 Proposed LEP 2015 VIOLET Clause 4.1E, 4.1F Area G - Clause 4.1F X 5000 m2 - Clause 4.2A(2) Y 1ha - Clause 4.2A(2)

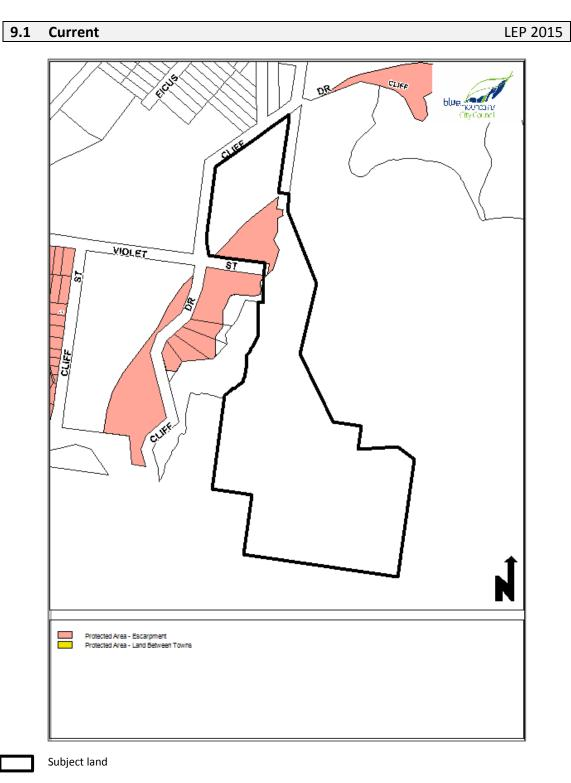


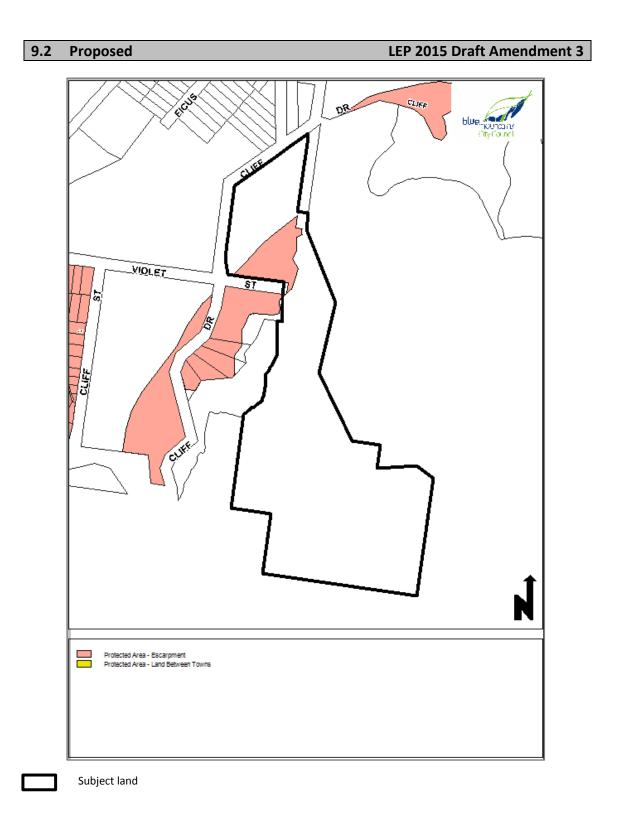
8 Riparian Lands and Watercourses





9 Scenic and Landscape Values



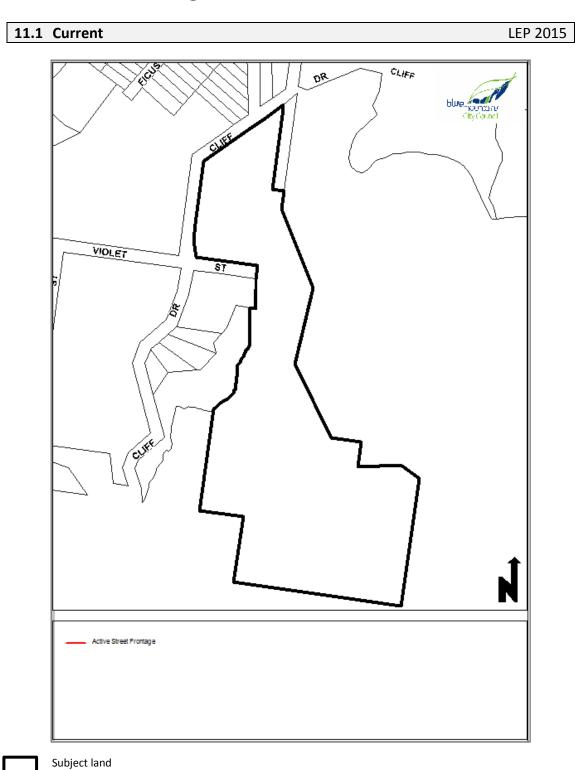


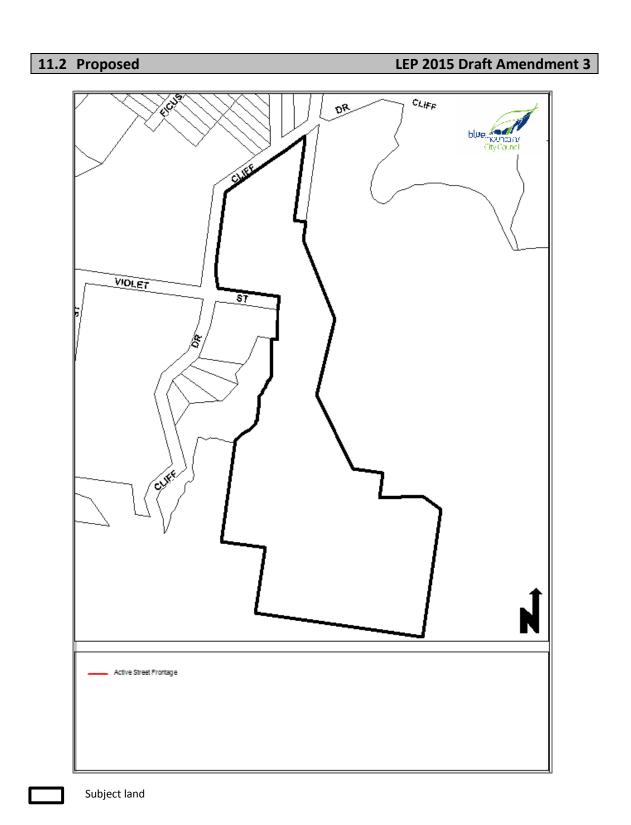
10 Built Character

10.1 Current 10.2 Proposed LEP 2015 Draft Amendment 3 LEP 2015 RE2/SP3-KA20 VIOLET VIOLET RE2/SP3-KA20 RE2/SP3-KA20 RE2/SP3-KA20 Village Precincts - Part 7
Period Housing Area Village Precincts - Part 7
Period Housing Area

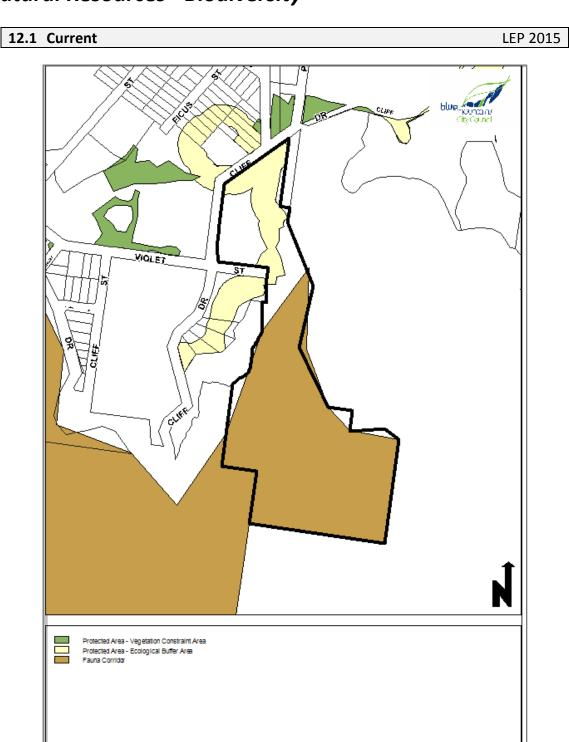
Subject land

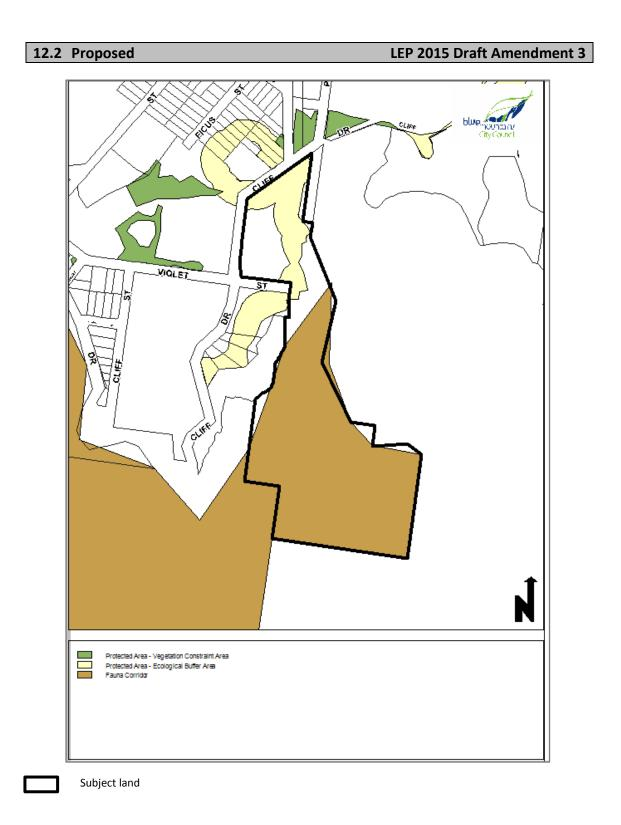
11 Active Street Frontages



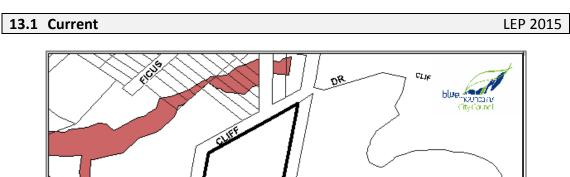


12 Natural Resources - Biodiversity

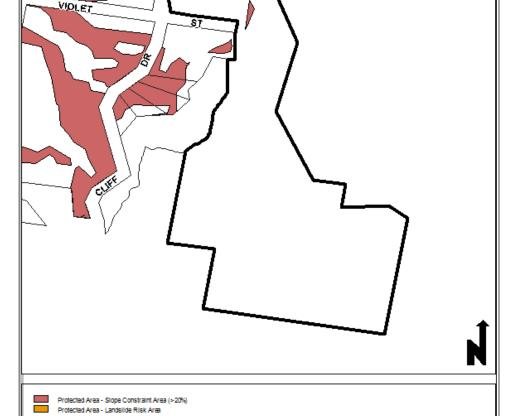




13 Natural Resources - Land

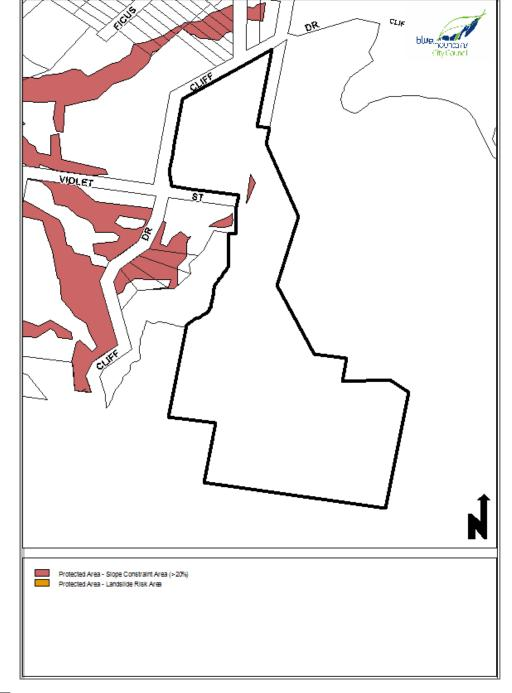


VIDLET ST









14 Key Sites

